


# **Preserving Access to Multnomah Falls**

## Historic Columbia River Highway viaducts to be restored and repaired 2024 to 2026

Considered one of the greatest engineering feats of the modern age, the Historic Columbia River Highway was the first planned scenic highway in the United States.

With the railroad on one side and a steep rock wall on the other, designers needed to be creative when constructing the historic highway near Multnomah Falls. Rather than building a retaining wall, where there is no room to do so, columns were used to build two elevated roadways – the east and west Multnomah Falls viaducts.

Starting in fall 2024, we are restoring the over 100year old viaducts. The east and west viaducts will be closed, one at a time, while work is underway.



Current photo of the west viaduct near rail line.



Looking up at Multnomah Falls and Benson Bridge.

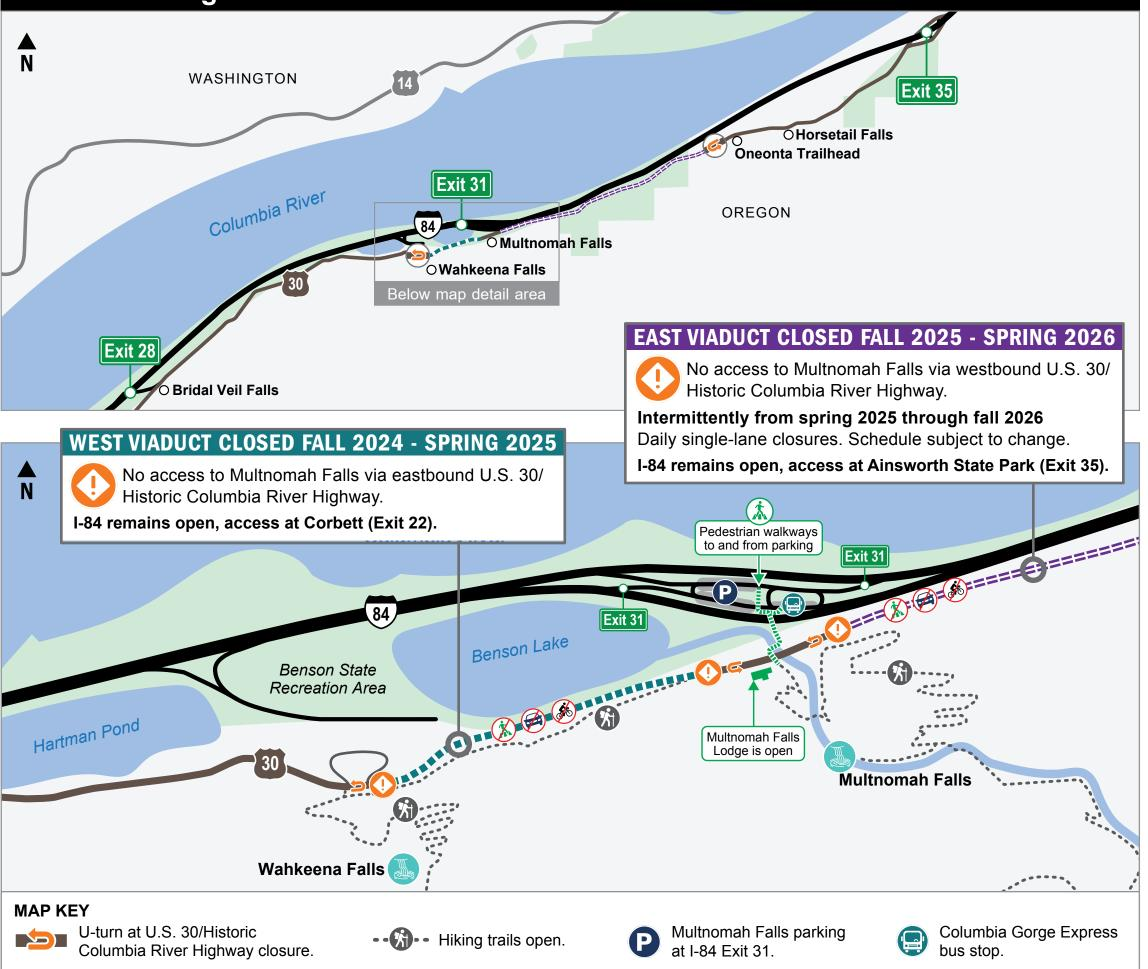


Historical image of the west viaduct next to rail line. Photo courtesy of the David Sell Collection

FALL 2023

COLUMBL RIVER HIGHWAY

# **Attention Gorge Visitors**




### **30** U.S. 30/HISTORIC COLUMBIA RIVER HIGHWAY'S RICH HISTORY

The Historic Columbia River Highway design dates back to 1914 with its dedication in 1916.





West Viaduct coming into Multnomah Falls



Photos courtesy of the David Sell Collection

### **Preserving Access to Multnomah Falls**

#### **Preserving History**

The two viaducts on either side of Multnomah Falls are over 100 years old and require repair and maintenance.

Starting in fall 2024, we are restoring the historic structures so they need minimal maintenance over the next 50 years and can continuing carrying traffic along the highway. Repairs include:

- Removing asphalt and installing new concrete surface to match the original 1914 design in color and texture.
- Repairing railings, vertical columns, and horizontal support beams to improve stabilization and address erosion.
- Replacing permanent signs to meet current standards.

# Anticipated construction schedule

This work will close one viaduct at a time over two winters starting in fall 2024. From spring through fall, the two-lane highway will be reduced to one lane with flaggers directing traffic on the Historic Columbia River Highway at night. Schedule subject to change.

- West viaduct closure: Fall 2024 through spring 2025
- East viaduct closure: Fall 2025 through spring 2026
- Nighttime single-lane closures: Intermittently 2024 through 2026



Historical image of the west viaduct next to rail line. Photo courtesy of the David Sell Collection

# Plan ahead and try something new

- Consider taking transit when traveling to the Gorge! The Gorge has multiple public and private bus options, including to destinations like Multnomah Falls. Visit <u>RideCatBus.org</u> or <u>ReadySetGorge.com</u> to find more information about routes, schedules and tickets.
  - If you are driving to Multnomah Falls, there is parking available off I-84 at Exit 31. You can find real-time traffic impacts and parking availability at the Exit 31 lot at <u>TripCheck.com</u>.

#### **QUESTIONS?**

Katelyn Jackson (503) 489-9057 Katelyn.Jackson@odot.oregon.gov

#### **MEDIA INQUIRIES**

Contact Don Hamilton (503) 704-7452 Don.Hamilton@odot.oregon.gov ¿Hablas español? Podemos proporcionar la información de esta publicación en español, por favor llame al 503-731-4128.

For ADA (Americans with Disabilities Act) or Civil Rights Title VI accommodations, translation/interpretation services, or more information call 503-731-4128, TTY 800-735-2900 or Oregon Relay Service 7-1-1.

For more information about projects occurring in the Columbia River Gorge visit the project website at i84GorgeConstruction.org

